# CERTIFICATE OF SURVEY

LOT 15, KINNE CAMP, SECTION 16, TOWNSHIP 139 NORTH, RANGE 29 WEST, CASS COUNTY, MINNESOTA

## **EXISTING DESCRIPTION:**

DEED TAX DUE: \$ 589.38

Date: April 04, 2019

Form No. 7-M- WARRANTY DEED
Corporation, Partnership or Limited Liability Company to Individual(s)

FOR VALUABLE CONSIDERATION, **Ponto Renfah, LLC**, a **limited liability company** under the **Minnesota**, Grantor, hereby conveys and warrants to **The Renfah Living Trust**, Grantee, real | **Cass** County, Minnesota, described as follows:

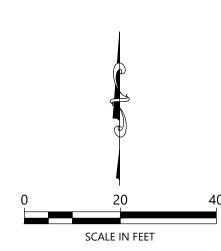
Legal Description attached hereto as Exhibit A and by this reference incorporated herein.

together with all hereditaments and appurtenances belonging thereto, subject to the following ex

#### EXHIBIT 'A'

Lot 15, Kinne Camp, Cass County, Minnesota.

A.P.N. 32-412-0150



ORIENTATION OF THIS BEARING SYSTEM IS BASED ON CASS COUNTY NORTH ZONE COORDINATES.

## LEGEND

- DENOTES IRON MONUMENT
  SET & MARKED BY LICENSE
  NO. 42656
- DENOTES MONUMENT FOUND
- X DENOTES CALCULATED POSITION


DENOTES EXISTING LP TANK


SCO LID DENOTES EXISTING SEPTIC VENT, SEPTIC CLEANOUT, & SEPTIC TANK LID

123.45) DENOTES PLAT AND/OR DEEDED MEASURE

## **NOTES:**

- 1. Zoning for subject tract = Shoreland Residential.
- 2. Parcel ID for subject tract = 32-412-0150.
- 3. Wetlands and improvements, other than those shown on this certificate, may exist that were not located during this survey.
- 4. All lines marked with flagging are only an approximation of the true boundary lines and are not to be used as an exact boundary location. Flagged lines should not be used for the establishment of improvements. To mark true boundary lines additional monumentation would be required.
- 5. This survey reflects the located shoreline at the time of this survey, not the Ordinary High Water Elevation (OHW).
- 6. Northern Engineering and Consulting, Inc. was not given nor has conducted a current title search for the subject property. Therefore the information contained in a title search may or may not be accurately shown on this certificate.
- 7. Linden Lane NW does not fall within the platted right of way south of Lot 15. Also, the existing septic mound lies within and beyond the platted right of way.







ERTIFICATE OF SURVE TOM HAFNER PO BOX 3299

JOB NO. <u>21-052</u> DATE: <u>3-24-2021</u>

SHEET NO.

F <u>1</u>

