CERTIFICATE OF SURVEY

LOT 11, BLACKWATER BAY, SECTION 25, TOWNSHIP 140 NORTH, RANGE 29 WEST, CASS COUNTY, MINNESOTA

EXISTING DESCRIPTION:

PID# 51-479-0110

A000609286
OFFICE OF THE COUNTY RECORDER
CASS COUNTY, MINNESOTA CERTIFIED, FILED, AND/OR 2/2/2015 3:35:53 PM **REC FEES: 46.00** KATHRYN M. NORBY CASS COUNTY RECORDER __ DEP TX#: 120809

RECORDED ELECTRONICALLY

WARRANTY DEED individual(s) to Joint Tenants eCRV number: 309403

DATE: January 26, 2015

Minnesota Uniform Conveyancing Bi

FOR VALUABLE CONSIDERATION,

DEED TAX DUE: \$ 1,155.00

Christopher J. LaCombe and Sandra K. LaCombe, Husband and Wife, CASS COUNTY, MN # _E020150031 Deed tax \$ 1,155.00

James Ekberg and Kay Ekberg , ("Grantee"), as Joint real property in CASS County, MINNESOTA legally described as follows:

Lot 11, Blackwater Bay, according to the map or plat thereof on file and of record in the Office of the County Recorder, Cass County, Minnesota Parcel ID: 51-479-0110

Check here if all or part of the described real property is Registered (Torrens)

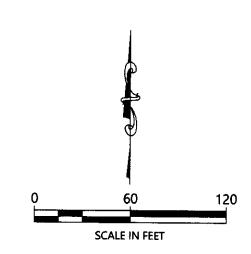
together with all hereditaments and appurtenances belonging thereto, subject to the following exceptions:

Check applicable box:

The Seller certifies that the Seller does not know of any wells on the described real property.

A well disclosure certificate accompanies this document or has been electronically filed. If electronically filed, insert WDC

I am familiar with the property described in this instrument and I certify that the status and number of wells on the described real property have not changed since the last previously filed well



ORIENTATION OF THIS BEARING SYSTEM IS BASED ON CASS COUNTY NORTH ZONE COORDINATES.

LEGEND

DENOTES IRON MONUMENT


DENOTES MONUMENT FOUND


DENOTES EXISTING LP TANK

DENOTES PLAT AND/OR DEEDED MEASURE (123.45)

NOTES:

- 1. Zoning for subject tract = Shoreland Residential.
- 2. Parcel ID for subject tract = 51-479-0110.
- 3. Wetlands and improvements, other than those shown on this certificate, may exist that were not located during this survey.
- 4. All lines marked with flagging are only an approximation of the true boundary lines and are not to be used as an exact boundary location. Flagged lines should not be used for the establishment of improvements. To mark true boundary lines additional monumentation would be required.
- 5. This survey reflects the located shoreline at the time of this survey, not the Ordinary High Water Elevation (OHW).
- 6. Northern Engineering and Consulting, Inc. was not given nor has conducted a current title search for the subject property. Therefore the information contained in a title search may or may not be accurately shown on this certificate.





HOUSE

1.5+/- ACRES

<u>G</u>ARAGE

OUTHOUSE

CENTERLINE OF DRIVE

50.00

FOUND MONUMENT LIES 1.62' NORTH

✓ SURVEY LINE

APPROXIMATE __ SHORELINE

LOCATED ON ~

10-08-2019

Blackwater Lake

