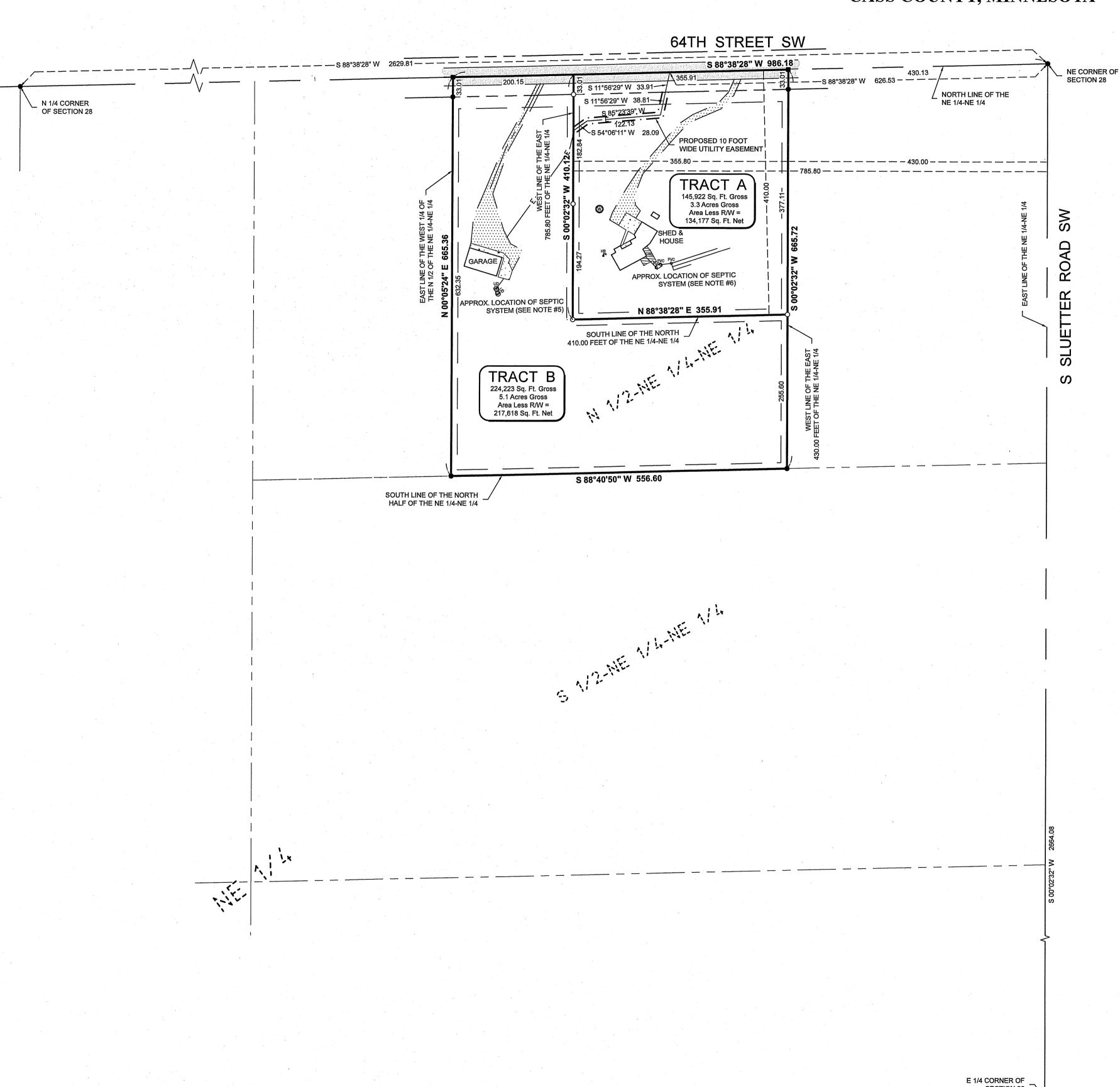
CERTIFICATE OF SURVEY

PART OF THE NORTHEAST QUARTER OF THE NORTHEAST QUARTER, SECTION 28, TOWNSHIP 136 NORTH, RANGE 29 WEST, CASS COUNTY, MINNESOTA



LEGAL DESCRIPTION PER DOCUMENT NUMBER A000612637

The North One-Half of the Northeast Quarter of the Northeast Quarter of Section 28, Township 136, Range 29, lying West of the East 430.00 feet thereof and lying East of the West One-Quarter of said North One-Half, Cass County, Minnesota.

together with all hereditaments and appurtenances.

EXCEPT: Restrictions, reservations, and easements of record, if any,

PROPOSED BOUNDARY DESCRIPTIONS:

The west 355.80 feet of the east 785.80 feet of the north 410.00 feet of the Northeast Quarter of the Northeast Quarter, Section 28, Township 136 North, Range 29 West, Cass County, Minnesota.

Subject to easements, restrictions and reservations of record. Subject to utility easement.

That part of the North Half of the Northeast Quarter of the Northeast Quarter, Section 28, Township 136 North, Range 29 West, Cass County, Minnesota, described as follows: Commencing at the northeast corner of said section; thence South 88 degrees 38 minutes 28 seconds West, assumed bearing, along the north line of said Northeast Quarter of the Northeast Quarter 430.13 feet to the west line of the east 430.00 feet of said Northeast Quarter of the Northeast Quarter; thence South 00 degrees 02 minutes 32 seconds West along said west line 410.12 feet to the south line of the north 410.00 feet of said Northeast Quarter of the Northeast Quarter, being the point of beginning of the tract to be herein described; thence continuing South 00 degrees 02 minutes 32 seconds West along said west line 255.60 feet to the south line of the north half of said Northeast Quarter of the Northeast Quarter; thence South 88 degrees 40 minutes 50 seconds West along said south line 556.60 feet to the east line of the West One Quarter of said Northeast Quarter of the Northeast Quarter; thence North 00 degrees 05 minutes 24 seconds East along said east line 665.36 feet to said north line; thence North 88 degrees 38 minutes 28 seconds East along said north line 200.15 feet to the west line of the east 785.80 feet of said Northeast Quarter of the Northeast Quarter; thence South 00 degrees 02 minutes 32 seconds West along said last described west line 410.12 feet to said south line of the north 410.00 feet; thence North 88 degrees 38 minutes 28 seconds East along said last described south line 355.91 feet, more or less, to the point of beginning.

Subject to easements, restrictions and reservations of record. Subject to and together with utility easement.

PROPOSED UTILITY EASEMENT DESCRIPTION:

A 10.00 foot wide easement for utility purposes over, under and across the Northeast Quarter of the Northeast Quarter, Section 28, Township 136 North, Range 29 West, Cass County, Minnesota, the centerline of said easement is described as follows: Commencing at the northeast corner of said section; thence South 88 degrees 38 minutes 28 seconds West, assumed bearing, along the north line of said Northeast Quarter of the Northeast Quarter 626.53 feet; thence South 11 degrees 56 minutes 29 seconds West 33.91 feet to the south right-of-way line of 64th Street SW being the point of beginning of the centerline to be herein described; thence South 11 degrees 56 minutes 29 seconds West 38.81 feet; thence South 85 degrees 23 minutes 39 seconds West 122.13 feet; thence South 54 degrees 06 minutes 11 seconds West 28.09 feet to the west line of the east 785.80 feet of said Northeast Quarter of the Northeast Quarter and said described centerline there terminating.

The sidelines of said easement shall be prolonged or shortened to terminate on said right-of-way line and said west line.

IMPERVIOUS CALCULATIONS

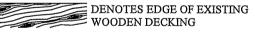
| EXISTING TRACT A | IMPERVIOUS AREA (sq.fl.) | Net Area (sq.ft) | Percent Impervious (sq.ft) |
|------------------|--------------------------------|---------------------|----------------------------------|
| Buildings | 2,670 | 134,177 | 2.0% |
| Concrete | 957 | 134,177 | 0.7% |
| Deck | 414 | 134,177 | 0.3% |
| Gravel | 4,064 | 134,177 | 3.0% |
| Total | 8,105 | 134,177 | 6.0% |

IMPERVIOUS CALCULATIONS

| EXISTING TRACT B | IMPERVIOUS AREA (sq.ft.) | Net Area (sq.ft) | Percent Impervious (sq.ft) |
|------------------|--------------------------------|---------------------|----------------------------------|
| Building | 1,820 | 217,618 | 0.8% |
| Concrete | 1,044 | 217,618 | 0.5% |
| Gravel | 6,690 | 217,618 | 3.1% |
| Total | 9,554 | 217,618 | 4.4% |

LEGEND

| | DENOTES EDGE OF EXIST BITUMINOUS |
|--|----------------------------------|
| | DENOTES EDGE OF EXIST GRAVEL |
| | DENOTES EDGE OF EXIST CONCRETE |
| | DELICATED ED OF STITES |



DENOTES EXISTING HOSE BIB PVC SCO LID DENOTES EXISTING SEPTIC VENT, SEPTIC CLEANOUT, &

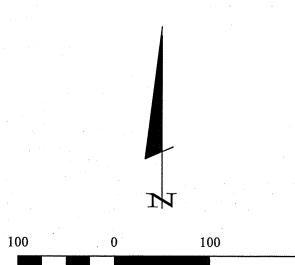
DENOTES EXISTING WELL

DENOTES FOUND PK NAIL

DENOTES MONUMENT FOUND

SET MARKED BY LICENSE

ORIENTATION OF THIS BEARING SYSTEM IS BASED ON THE NORTH LINE OF THE NE 1/4-NE 1/4 TO HAVE AN ASSUMED BEARING OF \$88°38'28" W.



SCALE IN FEET

NOTES:

- 1. Zoning for subject tract = "Rural Residential 2.5 (RR-2.5)".
- 2. There are no bluffs or wet lands within surveyed property. 3. Parcel ID of subject parcel: 22-028-1101.
- 4. The property address of subject parcel: 939 64th Street SW.
- 5. Approximate location of setic system per sketch prepared by Martin Joyce Septic Service, LLC.
- 6. Approximate location of septic system per sketch prepared by Maschler Septic Consultants, Inc.



1 OF 1