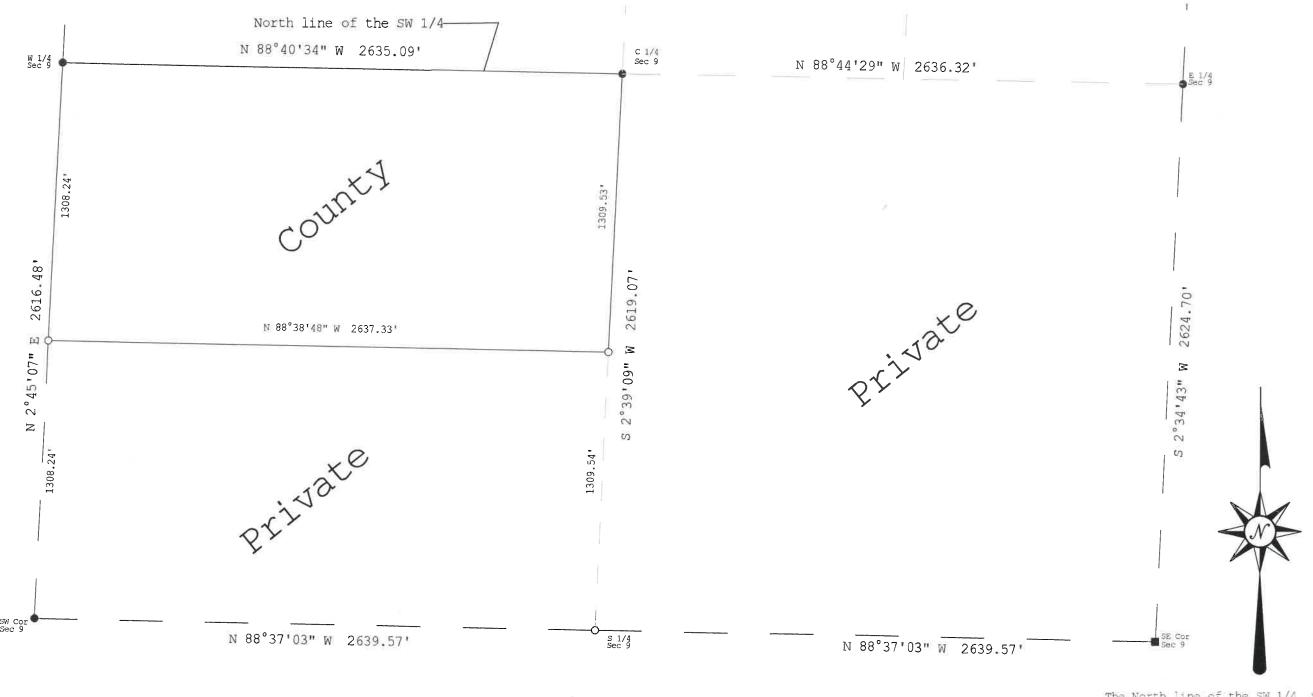
## Certificate of Survey for: CASS COUNTY LAND DEPARTMENT S 1/2 Sec. 9, Twp. 139 N., Rge.28 W.

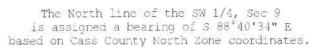


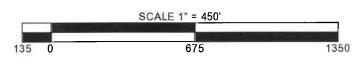


denotes iron monument found

denotes 7/8" iron pipe marked RLS 21367 set

denotes 8" square concrete monument found.





CASS COUNTY SU
8045 County Road 12

Walker, MN 56484

SURVEYOR



REVISIONS

I HEREBY CERTIFY THAT THIS SURVEY, PLAN
OR REPORT WAS PREPARED BY ME OR UNDER
MY DIRECT SUPERVISION AND THAT I AM A
DULY LICENSED LAND SURVEYOR UNDER THE
LAWS OF THE STATE OF MINNESOTA.

LAWS OF THE STATE OF MINNESOTA.

Terry L. Fréeman, MN LIC. NO. 21367 DATE

JOB NO. 2018.014

DATE 1-2-2019

SHEET NO.

\_1\_of\_<u>1</u>