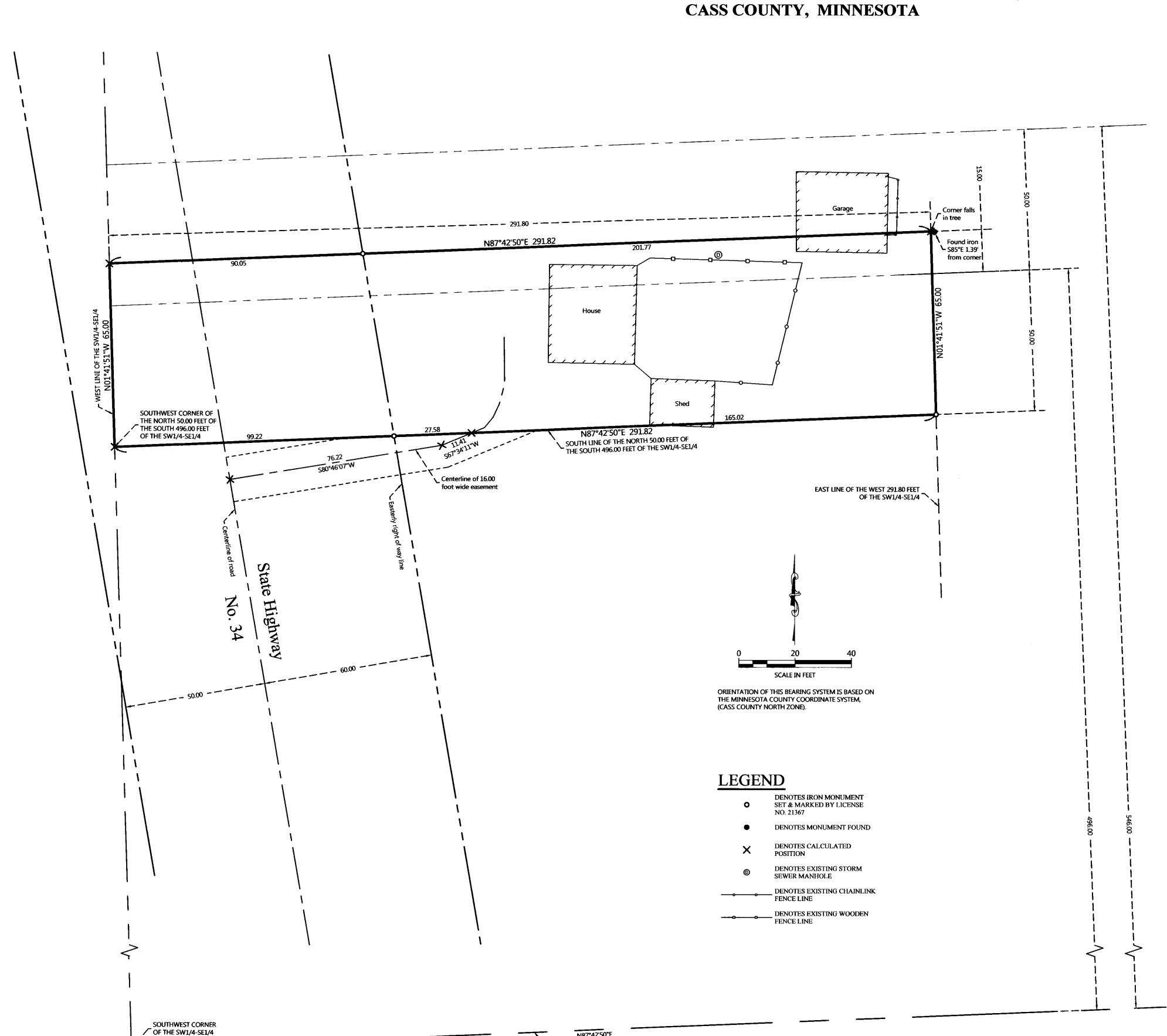
CERTIFICATE OF SURVEY


PART OF THE SOUTHWEST QUARTER OF THE SOUTHEAST QUARTER, SECTION 22, TOWNSHIP 142 NORTH, RANGE 31 WEST,



SOUTH LINE OF THE SW1/4-SE1/4

EXISTING DESCRIPTION:

OBTAINED FROM THE CASS COUNTY RECORDERS OFFICE.



8 0 1 4 9 9 7 Tx:4010607 A000565625 **OFFICE OF COUNTY RECORDER** CERTIFIED, FILED, AND/OR RECORDED ON 11/22/2010 11:27:28 AM PAGES: 3 REC FEES: 46.00 KATHRYN M. NORBY

Form No. 5-M - WARRANTY DEED

DEED TAX DUE: \$231.00 Date: November 15, 2010

FOR VALUABLE CONSIDERATION, Ernest L. Leschner and Deborah A. Leschner, husband and wife., Grantor, hereby conveys and warrants to Lisa M. Myhre and Joseph W. Kessler, wife and husband Grantees, as joint tenants, real property in Cass County, Minnesota, described as follows:


SEE ATTACHED EXHIBIT A

together with all hereditaments and appurtenances belonging thereto, subject to the following exceptions Covenants, conditions, reservations, restrictions and easements of record, if any.


Check box if applicable:

X The Seller certifies that the seller does not know of any wells on the above described real property. ☐ A well disclosure certificate accompanies this document.
☐ I am familiar with the property described in this instrumentand I certify that the status and number of wells on the described property have not changed since the last previously filed well disclosure certificate.

CASS COUNTY, MN # 1852 Deed tax \$ 231.00
Date 11/22/2010 By Carl



THIS INSTRUMENT WAS DRAFTED BY (NAME AND ADDRESS). (218) 547-7500



PO Box 494 Walker, Minnesota 56484 The First National Bank of Walke P.O. Box 520 Walker, Minnesota 56484

EXHIBIT A

The South 15 feet of North 50 feet of South 546 feet of the West 291.8 feet of the Southwest Quarter of the Southeast Quarter (SW ½ SE ½), Section Twenty-two (22), Township One Hundred Forty-two (142), Range Thirty-one (31). The North 50 feet of the South 496 feet of the West 291.8 feet of the Southwest Quarter of the Southeast Quarter (SW ½ SE ½).


Abstract Property in Cass County, Minnesota. Abstract Property in Cass County, Minnesot


PROPOSED DESCRIPTION:

16.00 FOOT WIDE EASEMENT
A 16.00 foot wide easement for ingress, egress, and utility purposes over, under, and across that part of the Southwest Quarter of the Southeast Quarter, Section22, Township 142 North, Range 31 West, Cass County, Minnesota, the centerline of said 16.00 foot easement is described as follows: COMMENCING at the southwest corner of the North 50.00 feet of the South 496.00 feet of said Southwest Quarter of the Southeast Quarter; thence North 87 degrees 42 minutes 50 seconds East, assigned bearing, along the south line of said North 50.00 feet of the South 496.00 feet, for a distance of 126.80 feet to the point of beginning of the centerline to be herein described; thence South 67 degrees 34 minutes 11 seconds West 11.41 feet; thence South 80 degrees 46 minutes 07 seconds West 76.22 feet to the intersection with the centerline of State Highway No. 34 and said described centerline there terminating. The sidelines of said 16.00 foot wide easement shall be prolonged or shortened to terminate on said south line of the North 50.00 feet of the South 496.00 feet.

NOTES:

- 1. Zoning for subject tract = Traditional Residential.
- 2. Parcel ID for subject tract = 96-022-4306.
- 3. Improvements, other than those shown on this certificate, may exist that were not located during this survey.
- 4. All lines marked with flagging are only an approximation of the true boundary lines and are not to be used as an exact boundary location. Flagged lines should not be used for the establishment of improvements. To mark true boundary lines, additional monumentation would be required.
- 5. Northern Engineering and Consulting, Inc. was not given nor has conducted a current title search for the subject property. Therefore the information contained in a title search may or may not be accurately shown on this certificate.







ERTIFIC/

JOB NO. <u>17-171</u> DATE: <u>06-22-2017</u> SHEET NO.