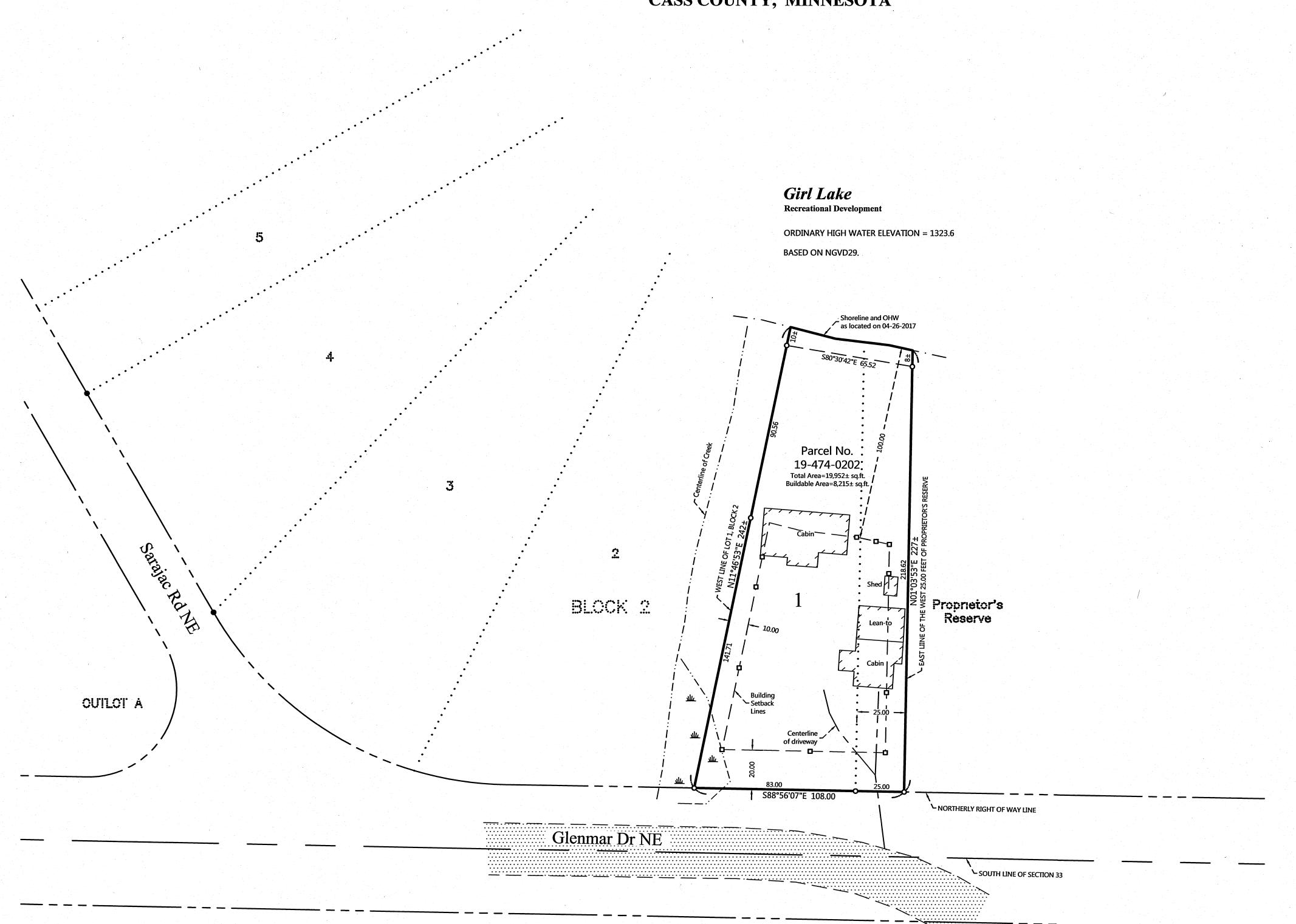
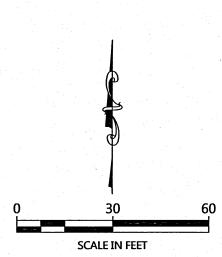
CERTIFICATE OF SURVEY

LOT 1, BLOCK 2, & THE WEST 25 FEET OF PROPRIETOR'S RESERVE, PINE GABLES OF THE NORTH, SECTION 33, TOWNSHIP 141 NORTH, RANGE 28 WEST, CASS COUNTY, MINNESOTA





ORIENTATION OF THIS BEARING SYSTEM IS BASED ON THE MINNESOTA COUNTY COORDINATE SYSTEM, (CASS COUNTY NORTH ZONE).

LEGEND


- DENOTES IRON MONUMENT SET & MARKED BY LICENSE NO. 21367
- DENOTES MONUMENT FOUND
- DENOTES SET LATH
- X DENOTES CALCULATED POSITION




DENOTES EDGE OF EXISTING
GRAVEL

NOTES:

- 1. Zoning for subject tract = Shoreland Residential.
- 2. Parcel ID for subject tract = 19-474-0202.
- 3. Wetlands and improvements, other than those shown on this certificate, may exist that were not located during this survey.
- 4. All lines marked with flagging are only an approximation of the true boundary lines and are not to be used as an exact boundary location. Flagged lines should not be used for the establishment of improvements. To mark true boundary lines, additional monumentation would be required.
- 5. Northern Engineering and Consulting, Inc. was not given nor has conducted a current title search for the subject property. Therefore the information contained in a title search may or may not be accurately shown on this certificate.







CERTIFICATE OF SURVEY
Larry Clark
3720 Wellington Court
Plymouth, MN 55441

JOB NO. <u>17-096</u>
DATE: <u>04-28-2017</u>
SHEET NO.