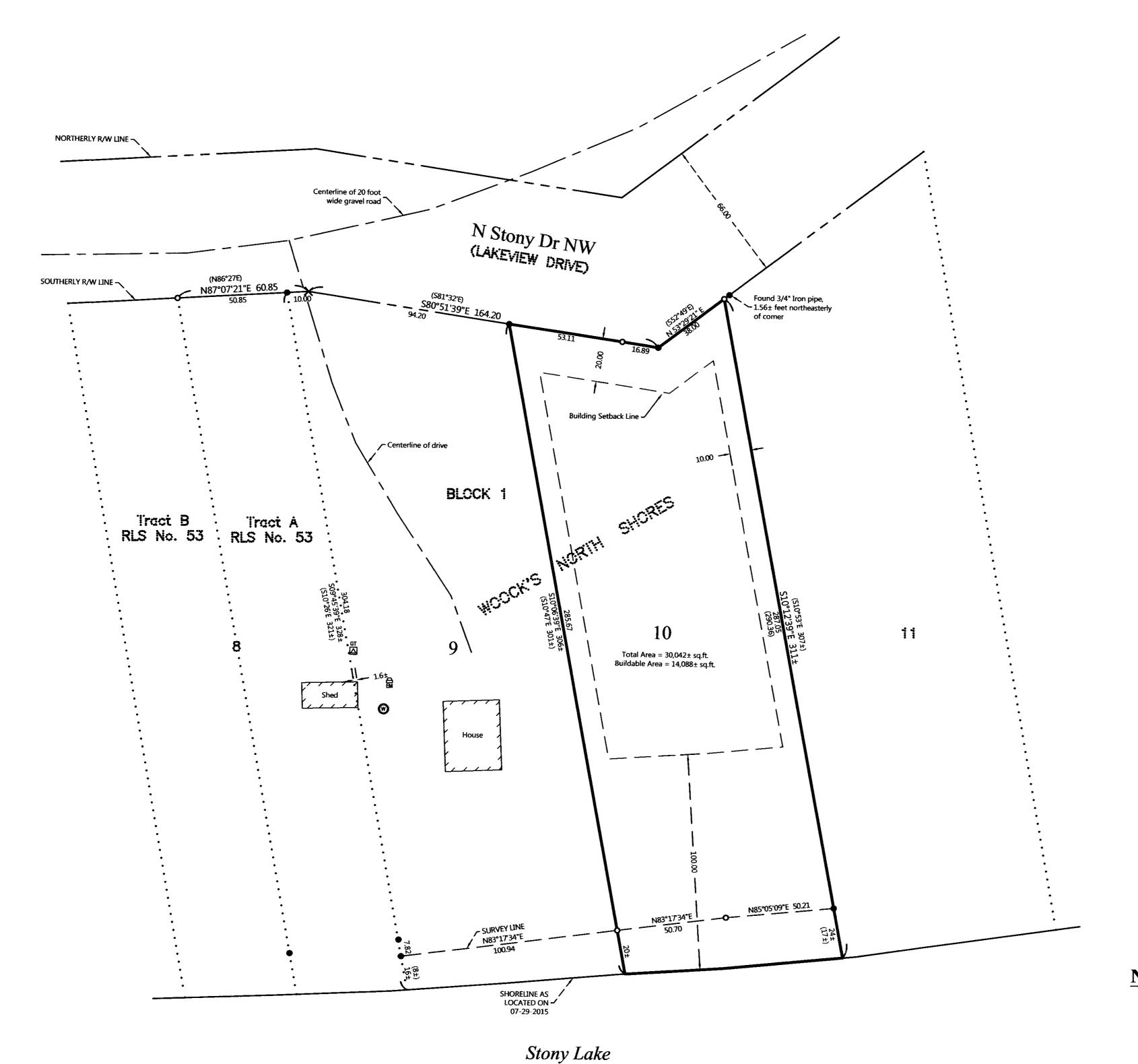
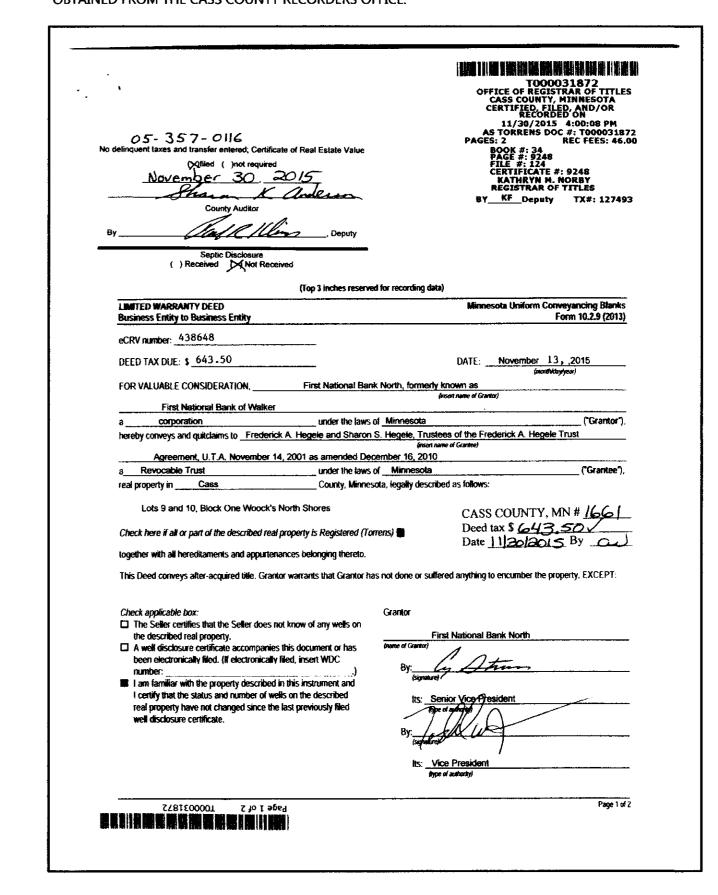
CERTIFICATE OF SURVEY

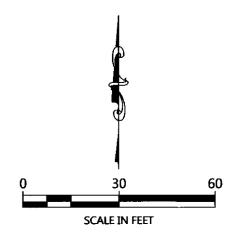
LOT 10, WOOCK'S NORTH SHORES, SECTION 5, TOWNSHIP 140 NORTH, RANGE 30 WEST, CASS COUNTY, MINNESOTA



EXISTING DESCRIPTION:

OBTAINED FROM THE CASS COUNTY RECORDERS OFFICE.





ORIENTATION OF THIS BEARING SYSTEM IS BASED ON CASS COUNTY NORTH ZONE COORDINATES.

LEGEND

- DENOTES IRON MONUMENT SET & MARKED BY LICENSE
- DENOTES MONUMENT FOUND
- DENOTES MONOMENT POUND
- X DENOTES CALCULATED POSITION

(123.45) DENOTES PLAT AND/OR DEEDED MEASURE

DENOTES EXISTING GROUND TRANSFORMER

DENOTES EXISTING ELECTRIC

DENOTES EXISTING WELL

RT WAS A AND R THE A 2656 NO. DATE DESCRIPTION

PREPARED BY ME OR UNDER MY DIRECT SUPERVISION AND THAT I AM A DULY LICENSED LAND SURVEYOR UNDER THE LAWS OF THE STATE OF MINNESOTA.

Dennis J. Warner Licensed Laws (100, 100, 1265)



TIFICATE OF SURVEY-LO

JOB NO. <u>17-147</u>
DATE: <u>06-13-2017</u>
SHEET NO.

NOTES:

- 1. Zoning for subject tract = Shoreland Residential.
- 2. Parcel ID for subject tract = 05-357-0116.
- 3. Wetlands and improvements, other than those shown on this certificate, may exist that were not located during this survey.
- 4. All lines marked with flagging are only an approximation of the true boundary lines and are not to be used as an exact boundary location. Flagged lines should not be used for the establishment of improvements. To mark true boundary lines, additional monumentation would be required.
- 5. This survey reflects the located shoreline at the time of this survey, not the Ordinary High Water Elevation (OHW).
- 6. Northern Engineering and Consulting, Inc. was not given nor has conducted a current title search for the subject property. Therefore the information contained in a title search may or may not be accurately shown on this certificate.