

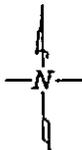
CERTIFICATE OF LOCATION OF GOVERNMENT CORNER

Witness Corner to the Meander Corner on the east side of a peninsula of Upper Milton Lake, common to Sections 2 and 11, Township 142 North, Range 26 West, of the Fifth Principal Meridian, Cass County, Minnesota.

November, 1997, Northern Lights Surveying and Mapping Inc. witnessed the meander corner position (proportioned between the Section corner common to Sections 2, 3, 10, and 11 and a theoretical quarter corner common to Sections 2 and 11) with a brass capped monument.

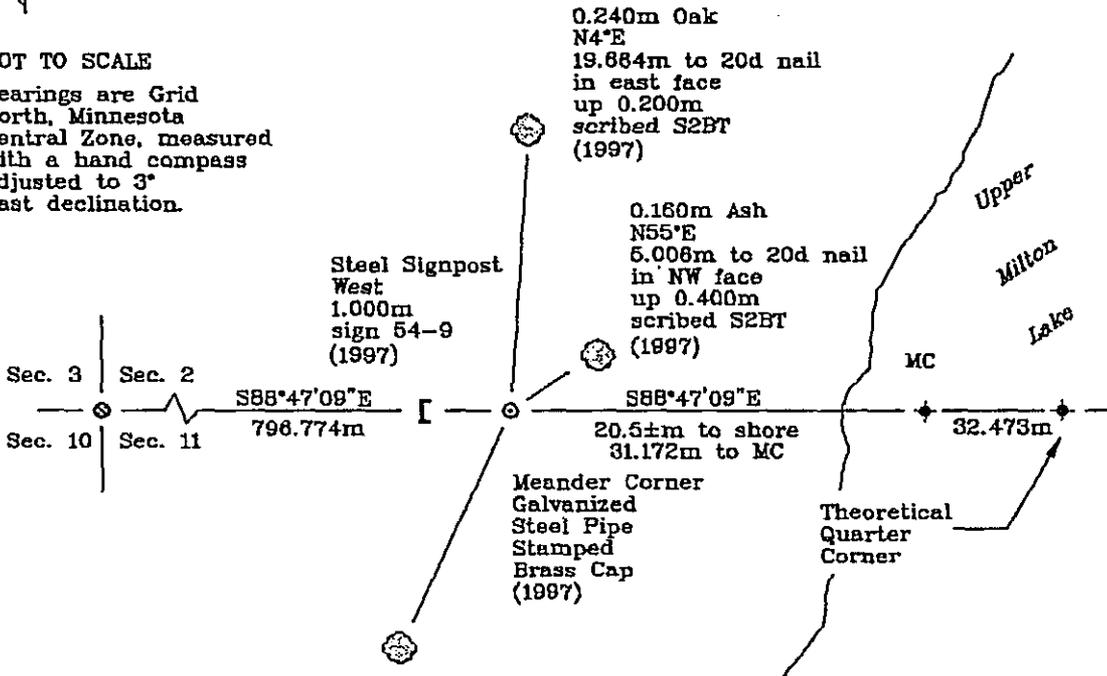
SKETCH OF REFERENCE TIES & EVIDENCE

T.142N., R.26W.



NOT TO SCALE

Bearings are Grid North, Minnesota Central Zone, measured with a hand compass adjusted to 3° East declination.



New bearing trees were blazed, scribed & painted red. A tag stating the bearing & distance was affixed to the tree. A nail was placed in the base of the tree and the distance was measured from the monument to the nail.


0.200m Ash
S24°W
17.618m to 20d nail
in NW face
up 0.250m
scribed S11BT
(1997)

0.240m Oak
N4°E
19.884m to 20d nail
in east face
up 0.200m
scribed S2BT
(1997)

0.160m Ash
N55°E
5.008m to 20d nail
in NW face
up 0.400m
scribed S2BT
(1997)

Meander Corner
Galvanized
Steel Pipe
Stamped
Brass Cap
(1997)

Theoretical
Quarter
Corner



400501

Statement of evidence relative to this corner location is on the back of this page

I hereby certify that this survey, plan, or report was prepared by me or under my direct supervision and that I am a duly Licensed Land Surveyor under the laws of the State of Minnesota.

Laverne Leuelling 5-20-1998
Laverne Leuelling Date

Registered Land Surveyor No. 16089
NORTHERN LIGHTS SURVEYING & MAPPING

OFFICE OF THE COUNTY RECORDER
County of Cass

I hereby certify that this document was filed in the Recorder's office.

Time: 1:50 P.M. Date: June 1st, 1998
Recorder Claudine Kaylor
By K.F. Deputy
DOCUMENT NO. 400501

Statement of Evidence

Witness Corner to the Meander Corner on the east side of a peninsula of Upper Milton Lake, common to Sections 2 and 11, Township 142 North, Range 26 West, of the Fifth Principal Meridian, Cass County, Minnesota.

1871; General Land Office (G.L.O.) survey notes; Deputy Surveyor E.W. Griffin set a wooden post for the meander corner and referenced it with the following:

6" Tamarack (0.152m)	6" Tamarack (0.152m)
S79°W	N55°W
20 Links (4.023m)	39 Links (7.846m)

Said records are on file with the Secretary of State, St. Paul, Minnesota; copies of these records are on file with the Cass County Surveyor's Office, Walker, Minnesota.

1979; United States Department of Agriculture - Forest Service (U.S.D.A.-F.S.) Field Book #3, p5: U.S.D.A.-F.S. crew conducted a search for the corner, but found no evidence. They noted an old beaver lodge near the area (Krauss/Hayes).

July 18 1997; Northern Lights Surveying and Mapping, Inc. crew of Foster, Smith, and Gerving set a 1.219m long, 0.015m diameter galvanized steel pipe with a 0.083m diameter brass cap at the proportioned meander corner position between the Section corner common to Sections 2, 3, 10, and 11, and the meander corner common to Sections 2 and 11, up 0.240m, and established references (see note November 21, below).

November 21, 1997; Bob Ruuhela and Brian Johnson of Kovanen Surveying, Inc., at the behest of Northern Lights Surveying and Mapping, Inc. moved the above monument and changed its stamping to that of a witness corner, and obliterated the witness marked in July. The meander corner position was proportioned between the aforementioned southwest corner of Section 2 and at the theoretical quarter corner common to Sections 2 and 11. For a description of the methodology, refer to the corner certificate E-18.19 filed by Northern Lights Surveying and Mapping, Inc. The following references were established:

0.240m Oak N4°E	0.160m Ash N55°E	0.200m Ash S24°W	Steel Signpost West
19.684m to 20d nail in east face up 0.200m scribed S2BT	5.006m to 20d nail in NW face up 0.400m scribed S2BT	17.618m to 20d nail in NW face up 0.250m scribed S11BT	1.000m sign 54-9

Northern Lights Surveying and Mapping, Inc. Slater Township Field Book #2, p.41.

Coordinates:

Itasca County North

Northing = 67,493.011 meters
Easting = 173,743.171 meters

State Plane Coordinate System
Minnesota Central Zone
NAD 83

Northing = 337,487.507 meters
Easting = 823,670.766 meters

Latitude = 47°08'10.25922" North
Longitude = 93°58'07.25022" West